ASPEN MOUNTAIN

ASPEN MOUNTAIN

RISTI, HYRUP'S AND WALSH'S SCHEDULED TO CLOSE AT 3 PM DAILY

THE CROWN JEWEL

Rising above the bustling energy of downtown Aspen, this is where it all began in 1947 with the single-seat Lift 1, which immediately became the longest chairlift in the world. More than 70 years later, Aspen remains a bucket-list ski resort for many. The main entry point to skiing or riding Aspen is the prominent Silver Queen Gondola that zips snow sports enthusiasts to the top of the mountain in under 15 minutes. Skiers and riders are then greeted with quick and easy access to over 3,000 vertical feet of terrain. Bell Mountain delivers Hollywood lines under the gondola with plenty of options for tree skiing, glades and bumps. Over on the right side of the mountain, the 'Dumps' supply a powder pocket haven amongst glistening Aspen trees. For speedsters, carving a turn on the iconic America's Downhill race course, host to World Cup ski racing for decades, is a must. Aspen Mountain might look small, but it skis big.



MOUNTAIN HIGHLIGHTS

FIRST TRACKS

POWDER TOURS

NASTAR SNOWSHOEING Be the first to enjoy newly groomed or fresh powder before the mountain officially opens for the day. Complimentary and available to upper-level intermediate skiers and snowboarders, ages 11 and up. To reserve, call 970-920-0755.

Snowcats take you to prime untracked stashes on the backside of Aspen Mountain where a typical day averages 10,000 vertical feet of untouched snow.

NASTAR course located on Silver Dip Swing trail. Offered daily, a naturalist from Aspen Center for Environmental Studies will lead two-hour guided snowshoe tours from the top of the Silver Queen

Gondola. Purchase tickets at any ticket window.

Race for a time and family glory on the public


Visit aspensnowmass.com for complete details of all highlights listed or ask at the nearest guest services location.

UPHILL POLICY Uphillers must be at the summit of Aspen Mountain by 9 am. Slope preparation maintenance equipment and snowmobiles will be in operation at any time day or night. Keep to the sides of trails, avoid blind spots, snowmaking lines and machinery, and stay out of the way of snowcats and snowmobiles at all times. Uphill traffic will not be permitted during avalanche control. No dogs allowed

ASPEN HIGHLANDS

RAW CHARACTER

Adored by locals and elite skiers and riders, Aspen Highlands has a duct-tapeto-diamonds vibe best understood by comparing two of its most famous gems: Highland Bowl and Cloud Nine Alpine Bistro. Highland Bowl is accessed by a 45-minute hike to the top of Highland Peak, where skiers and riders are greeted by a panorama punctuated by the towering Maroon Bells and Pyramid Peak. The Bowl then delivers expansive, expert terrain extending close to 2,500 vertical feet of pure heaven. Meanwhile, Cloud Nine Alpine Bistro offers up equal parts elegance and raucous fun with an afternoon ski-in-dance-out après ski scene that is unmatched. While Highlands may be defined by those outsized experiences, there's more: a surprising amount of intermediate terrain on the lower mountain. Other perks of skiing or riding Highlands? Free hot cider or tea at the guest service station.



MOUNTAIN HIGHLIGHTS

CLOUD NINE

ALPINE BISTRO

Enjoy a free snowcat ride up a third of the Highland BOWL SNOWCAT Bowl hike. Operates daily 10:30 am to 2:30 pm (conditions permitting)

This cozy cabin with a backdrop of the iconic Maroon Bells channels authentic European Alpine culture in a warm, welcoming environment, and it also happens to have the most boisterous après ski scene in North America. Dine at noon to enjoy raclette, fondue and

strudel while sipping wine or choose the 2 pm seating

for a raucous dance party and plenty of champagne.

Reservations recommended 970-923-8715. **SNOWCAT** DINNERS

Wednesday and Thursday nights at Cloud Nine Alpine Bistro offer an unmatched and decadent snowcat dining experience. Reservations required 970-923-8715.

Visit aspensnowmass.com for complete details of all highlights listed or ask at the nearest quest services location.

UPHILL POLICY Uphillers must be past the Merry-Go-Round restaurant by 9 am in order to proceed to the upper mountain. Keep to the sides of trails, avoid blind spots, snowmaking lines and machinery, and stay out of the way of snowcats and snowmobiles at all times. Uphill traffic is only permitted on designated and marked trails. Uphill traffic will not be permitted during avalanche control. No dogs allowed.

DON'T KNOW WHERE TO SKI? WANT TO FIND THE

Our Pros will lead you straight to untouched lines and serve up insider tips on the dining and après scene. And if you want some pointers on your form, they'll serve that up too. You've invested a lot to be here, why not have a Pro show you the best use of your

BEST RUNS TO RIDE? BOOK A GUIDED EXPERIENCE. time (and leg energy). Call 970-923-1227 to book.

HIGHLAND BOWL TRAIL INFO

Full Curl

Be One White Kitche

B-Fore

Grahamster'

10.760 ft / 3280 m 40°

11.195 ft / 3412 m 43°

11 320 ft / 3450 m 43°

11.440 ft / 3487 m 40°

11,720 ft / 3572 m 40°

11,900 ft / 3627 m 38°

12,000 ft / 3658 m 38°

12.200 ft / 3719 m 42°

12.320 ft / 3755 m 45°

12 392 ft / 3777 m 40° 12 350 ft / 3764 m 45°

12.300 ft / 3749 m 43° 12,240 ft / 3730 m 42°

12,200 ft / 3719 m 42°

12.000 ft / 3658 m 42°

11,900 ft / 3627 m 44°

11.800 ft / 3579 m 43°

11.780 ft / 3591 m 43°

11,440 ft / 3487 m 45°

Whip's Veneration 11,740 ft / 3578 m 40°

Hot Y's (Y-3 To Y-9) 11.220 ft / 3420 m 48°

OLYMPIC BOWL

E / SE

E / SE

E / SE

E / SE

NATIONAL FOREST AND IS

11,212 ft / 3,418 m Vertical Rise: 3,267 ft / 996 m Terrain: .675 acres / 273 hectares Number of Trails: Longest Run: 3 miles / 4.83 km Silver Queen Gondola, 1 highspeed quad, 1 high-speed triple, 2 quads, 3 doubles 10,755 riders per hour Lift Capacity: Average Annual Snowfall: ... 300 inches / 762 cm Snowmaking Capabilities: .. 210 acres / 85 hectares (33% of area) Easiest Terrain: More Difficult Terrain:..48%

Most Difficult Terrain:26%

> 11 675 ft / 3 559 m **Elevation Top: Vertical Rise** 3.635 ft / 1.108 m Terrain: **Number of Trails:** 3.5 miles / 5.63 kn 3 high-speed guads 2 triples Lift Capacity: 7,285 riders per hour

Snowmaking Capabilities: (20% of area) **Easiest Terrain:** None More Difficult Terrain: .23% Most Difficult Terrain: 12%

LIFT	VERTICAL RISE	RIDE TIM
Exhibition	1,950 ft / 594 m	
Loge Peak	1,800 ft / 549 m	
Deep Temerity	1,690 ft / 515 m	
Cloud Nine	1,116 ft / 340 m	
Thunderbowl	1,478 ft / 450 m	8.5 min.

ASPEN HIGHLANDS LEGEND

Ticket Office Restaurant Buses Warming Hut High-Speed Quad Snowcat Pickup P Day Parking Equipment transfer Public Lockers Least Difficult

> **Emergency Phone** 970-544-3052

ASPEN HIGHLANDS



Elevation Top of Highland Bowl: ... 12,392 ft / 3,777 m

1,040 acres / 421 hectares Average Annual Snowfall:.. .300 inches / 762 cm . 121 acres / 49 hectares

Expert Terrain: 65%

Ski Area Boundary Guest Service Contor Most Difficult Extreme Terrain

Equipment trans...
to other mountains

Hanology
Access Slow Skiing Flat Catwalk Four Mountain **∱**|∱

Symbols and color codes indicate the relative skiing difficulty for slopes and trails on Aspen Highlands only. For your own protection, do not start down a trail or slope until you know its degree of difficulty and never ski/ride a CLOSED trail.

Highland Bow

Hiking Trail

-- Uphill Route

FOUR MOUNTAIN INFORMATION

ASPEN MOUNTAIN IS LOCATE

UNDER PERMIT FROM THE

Jnmanned aerial drone

use is prohibited at all

EXCEPTIONAL GUEST SERVICES

Symbols and color codes indicate the relative skiing difficulty for

do not start down a trail or slope until you know its degree of

difficulty and never ski/ride a CLOSED trail.

slopes and trails on Aspen Mountain only. For your own protection

ASPEN SNOWMASS GUEST SERVICES

nditions permitting, lifts open at 9 am and close at 3:30 pm

Ski Patrol

NASTAR

High-Speed Quad Snowshoe Trails Handicapped

ASPEN MOUNTAIN LEGEND

Extreme Terrain Warming Hut

Most Difficult

Secondary Lift

Flat Catwalk

--- Uphill Route

Slow Skiing

Expert Only

• Offered on all four mountains, providing direction, lost and found, FREE goodies

Ticket Office

Public Lockers

Emergency Phone

970-920-0723

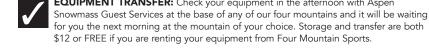
Restaurant

Buses

- \bullet Ambassadors are easily identified by "i" symbols on their purple jackets. • FREE daily mountain orientation tours. 10:30 am and 1:30 pm. Skiers/riders level
- FREE historical tours on Aspen Mountain (Fridays, 11 am and 1 pm) and on Snowmass (Tuesdays, 11 am and 1 pm).

SKI & SNOWBOARD SCHOOLS: Aspen Snowmass has some of the best Pros in the

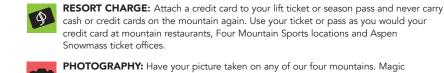
industry and are ready to help you take your skiing or snowboarding to the next level. With everything from guided experiences and private lessons to park-and-pipe tutorials and group lessons, sign-up and get ready to love your day on the slopes. Every lesson is 100% guaranteed. Call 970-923-1227 for information and meeting locations **EQUIPMENT TRANSFER:** Check your equipment in the afternoon with Aspen



\$12 or FREE if you are renting your equipment from Four Mountain Sports FOUR MOUNTAIN SPORTS SKI & SNOWBOARD RENTALS: The only outfitter with convenient locations at the base of all four mountains. Four Mountain Sports offers FREE storage and transfer for all rentals. Drop off gear at one of the many corrals at the end of the

day, and pick it up at the mountain of your choice the next morning. You can also swap out

equipment at any location to better suit the conditions or to try something new. FOUR MOUNTAIN SPORTS AND FOUR MOUNTAIN KIDS RETAIL: Stocked with the latest and greatest ski gear including goggles, helmets, outerwear and streetwear. A Helly Hansen concept store is located in Four Mountain Sports, Aspen. In Aspen and the Snowmass Mall, a freeride-focused snowboard shop provides gear and clothing that's inspired by snowboard and surf styles. Four Mountain Sports and the Aspen Logo Store are



also the exclusive locations for official Aspen Snowmass branded merchandise





Memories specializes in family portraits, action photos, children's portraits and races.

NORDIC TRAILS: Over 90 kilometers/60 miles of FREE cross-country ski and snowshoe trails within Aspen, Snowmass and Basalt. Information & trail conditions: 970-429-2039 or aspennordic.com

THE WHITE RIVER NATIONAL FOREST: Working in partnership with the U.S. Forest Service, Aspen Skiing Company strives to provide high-quality recreation experiences on National Forest System land. Chat with a Forest Service Ranger at our Guest Service Centers, visit the Wapiti Wildlife Center at the top of Elk Camp on Snowmass, take a nature tour, or simply stop at the top of one of our mountains to enjoy the spectacular scenery of the surrounding White River National Forest.

PROTECT OUR WINTERS: Help us solve climate change. Join protectourwinters.org.

Superpoop! With every 3,000 feet you climb in altitude, UV levels increase by 10% to 12% - so don't forget the SPF! You can find Supergoop! at our Guest Service Centers on each mountain or at Four Mountain Sports **RXBAR** Daily afternoon sampling at the base of each mountain.

others and be aware that there are elements of risk in skiing. Common sense and

personal awareness can help reduce accidents. Aspen Skiing Company does not

permit children in child carriers or backpacks while skiing or riding on any of our

SAFETY Skiing and snowboarding can be enjoyed in many ways. Always show courtesy to

four mountains. Observe your responsibility code listed below and share with other skiers and riders the responsibility for a great skiing and riding experience.

• Know your ability level and ski/ride within it.

1. Always stay in control. 2. People ahead of you have the right of way. 3. Stop in a safe place for you and others. 4. Whenever starting downhill or merging, look uphill and yield.

5. Use devices to help prevent runaway equipment. 6. Observe signs and warnings, and keep off closed trails 7. Know how to use the lifts safely.

Be safety conscious and KNOW THE CODE. IT'S YOUR RESPONSIBILITY. This is a partial list. Officially endorsed by: NATIONAL SKI AREAS ASSOCIATION.

SKI PATROL: Please do not hesitate to ask ski patrol for help or information. Emergency phone numbers are listed in the legend for each individual mountain. Report all accidents to ski patrol immediately. Ski patrol closes the trails whenever it is deemed necessary. Respect all closed trail signs. Skiers/snowboarders shall not enter a trail that is closed. All skiers/ snowboarders involved in a collision must leave their names and addresses with ski patrol.

Natural and man-made objects exist and may not be marked • Mountain operations continue during the day including snowmaking, grooming activities and the

use of snowmobiles on the ski area. • It is a violation of Colorado law to leave the scene of an accident if you are involved in a collision

their age or ability. Helmets are required for children/teens ages 17 and under participating in Ski & Snowboard Schools lessons and for all participants, regardless of age, in terrain pipe & park lessons.

HELMETS: We strongly recommend helmet usage for all skiers and snowboarders, regardless of

EXTREME TERRAIN: Any place within the ski area boundary containing cliffs with a minimum 20-foot rise over a 15-foot run, and slopes with a minimum 50-degree average pitch over a 100-foot run.

FREESTYLE TERRAIN: Includes, but is not limited to, terrain parks and terrain park features such as jumps, rails, fun boxes and all other constructed and natural features, halfpipes, quarterpipes and bump terrain.

TERRAIN PARK USERS' GUIDE

1. Make a plan: Every time you use freestyle terrain, make a plan for each feature you want to use. Your speed, approach and take off will directly affect your maneuver and landing. FREESTYLE TERRAIN 2. Look before you leap: Scope around the jumps first, not over them. Know landings are clear, and clear yourself out of the landing area.

3. Easy style it: Start small and work your way up. 4. **Respect gets respect:** From the liftline through the park.

Jibbing is for the designated parks and appropriate features. Please respect our property and facilities.

TREE WELL AND DEEP-SNOW SAFETY: If you decide to leave the groomed trails, you are voluntarily accepting the risk of a deep-snow immersion accident. A deep-snow or tree-well immersion accident occurs when a skier or rider falls into an area of deep unconsolidated snow and becomes immobilized and suffocates. Deaths resulting from these kinds of accidents are referred to as SIS or Snow Immersion Suffocation. Visit www.nsaa.org/safety-programs/tree-well-deep-snow-safety/ and become educated on how to reduce risk through your own action and awareness.

BACKCOUNTRY: Backcountry travel can be extremely dangerous and can result in serious injury or death. There is no ski patrol, avalanche control or other Ski Area Services beyond the ski area boundaries. Access to public lands beyond the ski area boundary may be made through U.S. Forest Service access points. Rescue in the backcountry is under the jurisdiction of the Pitkin County Sheriff's Office. Backcountry rescues, if available and possible, are difficult and expensive.

ON-MOUNTAIN CULINARY EXPERIENCES

ELK CAMP Graceful architecture, magnificent views and delectable dining options. Diners take their pick of organic and mindfully-sourced menu items – such as rotisserie chicken, an expansive salad bar and artisan pizza - or choose from a wide selection of comfort food sure to please every member of

features modern Italian fare served from an open, live-action kitchen. Happily accepting reservations as well as walk-ins. Reservations 970-923-8715.

SAM'S A new Italian restaurant located at the top of Sam's Knob. The sophisticated yet lively experience

UP 4 PIZZA Savor a bubbling, cheesy pizza, a delicious hot soup or famous chocolate chip cookies with some of the best views on the mountain.

TWO CREEKS CAFÉ At the base of the Two Creeks lift. Offering fresh-baked breakfast bites, coffee, ULLRHOF Ski-in, ski-out restaurant at the base of Big Burn. Bite into diner-licious fare such as grilled

LYNN BRITT CABIN Its ties to the rustic American West are evident in its cuisines - elk stroganoff, panseared Colorado trout and bison stew. Lunch offered daily, reservations 970-923-8715. Snowcat dinners offered Tuesdays, Wednesdays and Thursdays, reservations required 970-923-8715.

local grass fed beef burgers, hot dogs, hand-cut fries and handcrafted milkshakes.

GWYN'S HIGH ALPINE CAFÉ Hearty soups, specialty salads, wild game and homemade desserts. Dining Room: Creative cuisine from the Alps to the Pacific Rim with an extensive wine list. Reservations 970-923-5188.

ASPEN MOUNTAIN

views and a toasty fireplace

SUNDECK Serving fresh, creative fare at 11,212 feet. Savor traditional mountain favorites from the grill and pizza oven, or specialty soups, salads and Asian wok dishes made to order. Sensational

ELEMENT 47 The Little Nell's hottest restaurant serves artful, contemporary Colorado fare for breakfast, lunch, après and dinner. Colorado spirits and beers complement a prestigious wine list. Savor worldclass service, unique artwork and unforgettable fare in an approachable environment. 970-920-6330

AJAX TAVERN Ski into the Tavern's idyllic, sun-drenched patio for lunch, après ski and dinner. Feast on innovative comfort fare featuring Colorado's sustainably raised meats and seasonal produce or sip cocktails in a "see and be seen" atmosphere. 970-920-6334

BONNIE'S European cuisine with popular menu items such as house-made chili and homemade apple strudel.

CLOUD NINE ALPINE BISTRO Legendary cabin serving authentic Alpine cuisine like fondue and raclette. Reservations recommended. Available for snowcat dinner rides and private parties. Reservations required 970-925-8715.

MERRY-GO-ROUND Convenient quick-bite spot. New, modern approach extends beyond the interior to the restaurant's take on cuisine: organic foods are creatively prepared, with plenty of options for vegetarians and kids.

BUMPS Freshly prepared pastas, homemade soups, pizzas, fresh grill selections and crisp salads. THE CLIFFHOUSE Featuring our unique on-mountain Mongolian Grill, Vietnamese Pho and

panoramic views of the dramatic Pyramid Peak and Maroon Creek Valley. Whether you're planning a casual get-together, a Rocky Mountain wedding or an elegant corporate dinner, ASC Catering excels in the planning and success of your ASC Edering event. For more information, call our catering professionals at 970-300-7681.

INTERACT WITH US 844-895-2051

Check us out online: aspensnowmass.com **Services team:** 800-525-6200 x4715 or

Contact our American Express® Concierge

Call Stay Aspen Snowmass to book your next trip: 877-902-9463

• Follow us on Twitter: @aspensnowmass Watch our videos: youtube.com/aspensnowmass Check out our Instagram pics:















SPECIAL THANKS TO OUR RESORT PARTNERS

Like us on Facebook

facebook.com/aspensnowmass

SENTIENTJET Coulcila HUBLOT

BUTTERMILK

ONE MOUNTAIN, MULTIPLE PERSONALITIES

Buttermilk might seem small compared to its sister resorts, but don't be fooled. This mountain packs a mighty punch. Families and beginners will love its easy accessibility, streamlined Ski & Snowboard School, and uncrowded beginner and intermediate groomers. Simply put, it's one of the best places in the world to learn to ski or snowboard. Buttermilk is also home to the famous X Games Aspen terrain park, where action-sports superheroes Shaun White and Alex Ferreira have soared through the air and into the history books. For fitness fiends, Buttermilk caters to the booming uphill culture. Dozens of skiers get their blood pumping by skinning up the mountain every day. Everyone's reward for reaching the top? A view of Pyramid Peak that gives you goosebumps.

MOUNTAIN HIGHLIGHTS

X GAMES ASPEN January 23-26, see more than 200 of the world's best athletes in the disciplines of ski, snowboard and snowmobile

coveted medals in action sports.

throw-down for the most

FORT FROG kid's center hidden in a slide, cargo nets, picnic tables and three

An interactive on-mountain the trees with rope bridges, lookout towers.

Visit aspensnowmass.com for complete details of all highlights listed or ask at the nearest guest services location.

A local's favorite where guests can skin or hike up under the full moon to dinner and live music at the Cliffhouse restaurant located on top of Buttermilk.

THE HIDEOUT FULL MOON DINNERS State-of-the-art children's facility that seamlessly blends Buttermilk's kid-friendly terrain with a variety of fun, indoor activities for our youngest skiers, ages 2 to 6.

> BUTTERMILK IS LOCATED IN THE WHITE RIVER

NATIONAL FOREST AND IS UNDER PERMIT FROM THE

.. 12,510 ft / 3,813 m

.11,835 ft / 3,607 m

.. 3,342 acres / 1,352 hectares

18-passenger gondola,

1 pulse gondola, 1 high

speed 6-passenger lift, 8 high-speed quad lifts,

2 platter pulls, 4 Ski & Snowboard School lifts .. 32,688 riders per hour

.. 4,406 ft / 1,343 m

.. 5.3 miles/8.5 km

Average Annual Snowfall 300 inches / 762 cm

Elevation Top of

Number of Trails

Vertical Rise

Longest Run.

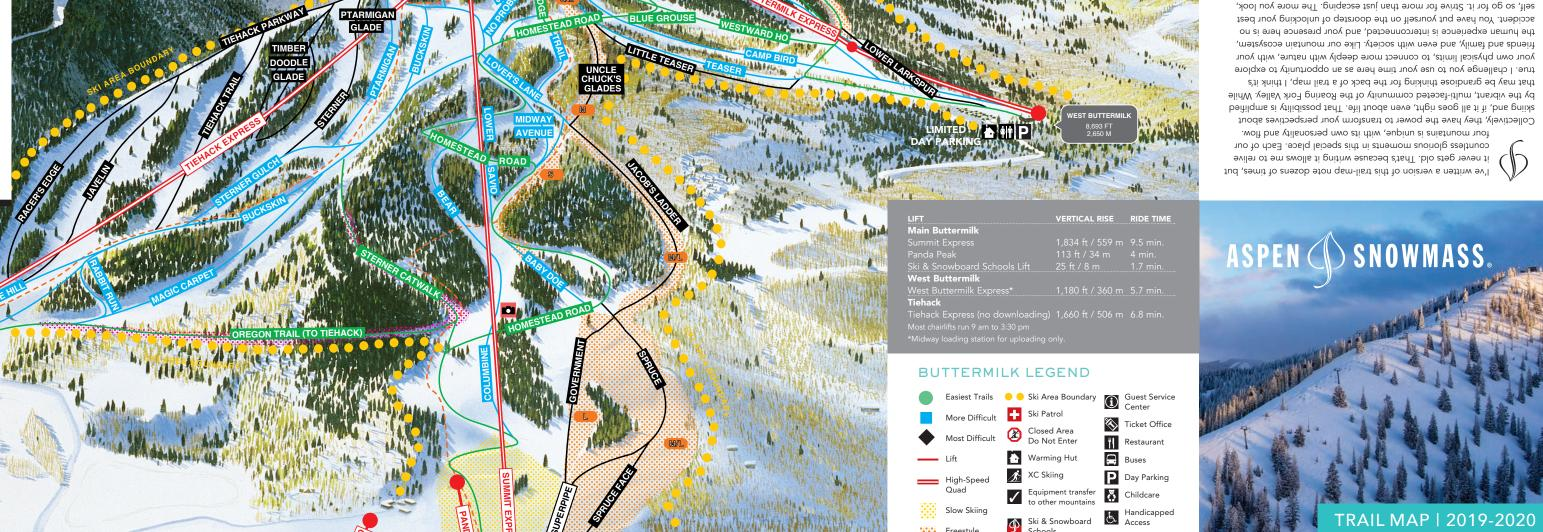
Lift Capacity.

TIEHACK ROAD

TO TIEHACK LIFT

UPHILL POLICY Uphilling allowed all day on designated routes. Keep to the sides of trails, avoid blind spots, snowmaking lines and machinery, and stay out of the way of snowcats and snowmobiles at all times. Uphill access to main Buttermilk will be limited during the X Games. No downloading on the Tiehack lift. No dogs allowed.





SNOWMASS

MASSIVE EXPANSE OF VARIED TERRAIN

Snowmass is massive: 98 Trails, 3,342 acres of terrain, and 4,406 vertical feet of skiing and riding. From the gladed trees of Burnt Mountain and the expert couloirs in Hanging Valley to miles of intermediate cruisers like Sneaky's and dedicated beginner areas, Snowmass truly has it all. For little ones, The Treehouse Kids Adventure Center rolls out the red carpet with custom themed playrooms like the Bear Den, and the swooping turns of the Breathtaker Alpine Coaster offer endless giggles for all ages. Throw in the varying terrain parks and the hundreds of top-notch Ski & Snowboard School Pros, and you have the perfect package for

Aspen Snowmass is committed to sustainability, which is why we print our trail

map on Stone Paper® – a waterproof, tear-resistant paper alternative made

from recycled and reclaimed stone. No trees, water, bleaches or dyes were

used in its production. Please recycle this map when finished.

Learn more about our sustainability efforts at giveaflake.com.

MOUNTAIN HIGHLIGHTS

lively experience features modern Italian fare served from an open, live-action kitchen, a slipper room, fireplace with relaxed seating and a stylish deck to take in the sweeping views of the Elk Mountains. Reservations 970-923-8715. BREATHTAKER LPINE COASTER

The alpine coaster is a heart-pumping ride through the trees that drops more than 400 vertical feet along a mile of winding track. Adjacent to the coaster is the tubing arena

to the Lynn Britt Cabin located mid-mountain for an authentic

Ski or snowboard with a naturalist and learn about our highalpine environment. Free tours at 11 am and 1 pm daily.

Aspen Snowmass introduces a new Italian restaurant located at 10,620 ft. at the top of Sam's Knob. The sophisticated yet

JLLR NIGHTS

which offers lift served tubing lanes. We honor Ullr the Norse God of Snow with a nighttime,

winter wonderland party at Elk Camp, perfect for families. On select nights. See website for schedule.

SNOWCAT DINNERS A unique dining experience in which a snowcat takes guests

Be the first to enjoy newly groomed or fresh powder on Elk Camp before the mountain officially opens for the day. Complimentary and available to upper-level intermediate skiers and snowboarders, ages 11 and up on Mondays, Wednesdays and Fridays. Must have valid lift ticket or season pass. To reserve, call 970-923-0560.

Meet at the Wildlife Center at the top of Elk Camp.

western Colorado meal. Offered Tuesday-Thursday.

ILDLIFE CENTER NATURE TOURS

NASTAR

Race for a time and family glory on the public NASTAR course located on Blue Grouse trail. Call 970-923-0560 for information and opening times.

NOWSHOEING Offered daily, a naturalist from Aspen Center for Environmental Studies will lead two-hour guided snowshoe tours from the top of the Elk Camp Gondola. Purchase tickets at any ticket window.

Visit **aspensnowmass.com** for complete details of all highlights listed or ask at the nearest guest services location.

UPHILL POLICY Uphilling allowed all day on preferred routes. Keep to the sides of trails, avoid blind spots, snowmaking lines and machinery, and stay out of the way of snowcats and snowmobiles at all times. Some access may be closed during snowmaking season. No dogs allowed.





BUTTERMILK

Terrain Area

Flat Catwalk

slopes and trails on Buttermilk only. For your own p

Emergency Phone

970-920-0969

___ Uphill Route

mation and grooming reports by mountain. Plus earn g in to track yourselt on all tour trail maps and access lift

DOWNLOAD, LOG IN, GET REWARDED.

well as how we can improve upon our operations and aspirations.

I want to hear about it. So please feel free to tell me what you discover, as

the more you will see, and the more fulfilled you will feel. And of course,

Symbols and color codes indicate the relative skiing difficulty r slopes and trails on Snowmass only. For your own protection, de not start down a trail or slope until you know its degree of difficulty